

Source: NearMap July 2016

Planning Proposal: Gore Hill

Figure 2
Aerial Photo - Land to which the Planning Proposal Relates



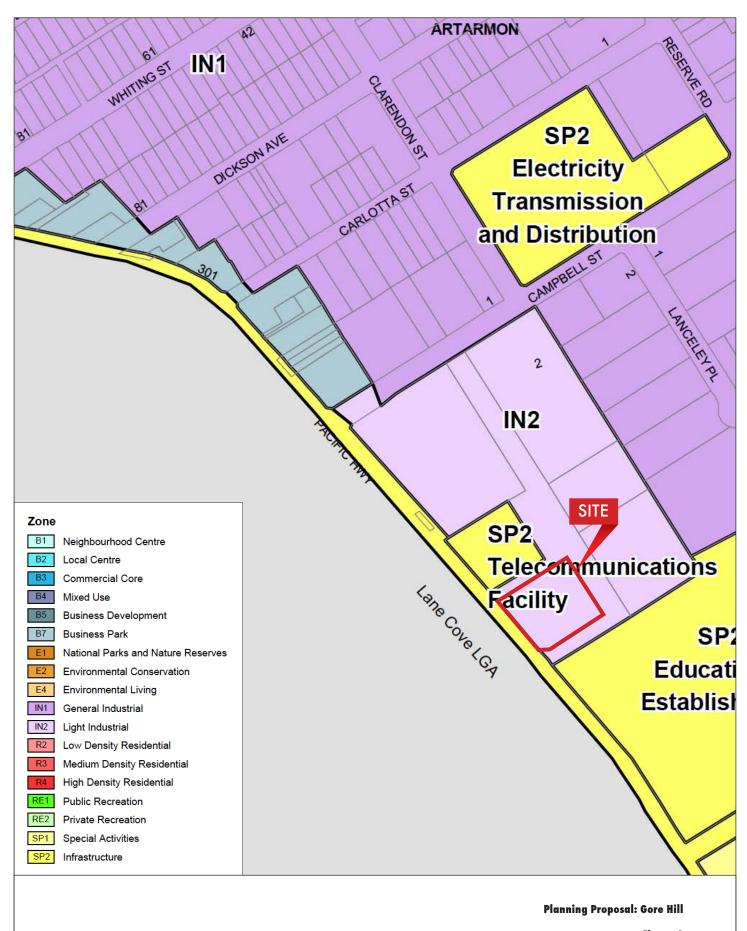


Figure 3

Excerpt from Willoughby LEP 2012 - Land Zoning Map Land to which the Planning Proposal Relates



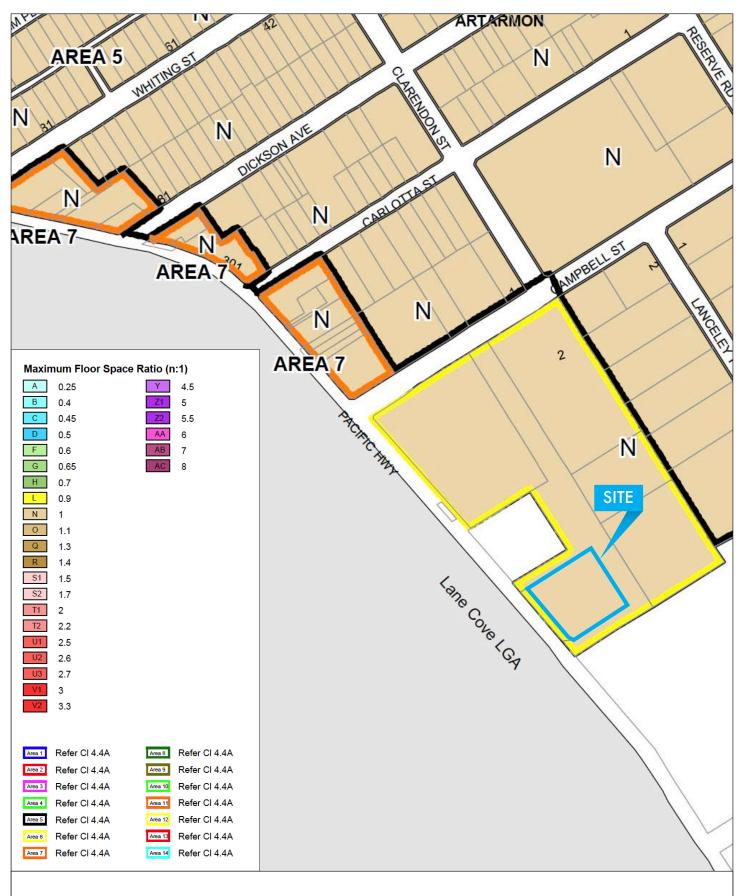


Planning Proposal: Gore Hill

Figure 4

Excerpt from Willoughby LEP 2012 - Height of Buildings Map Land to which the Planning Proposal Relates



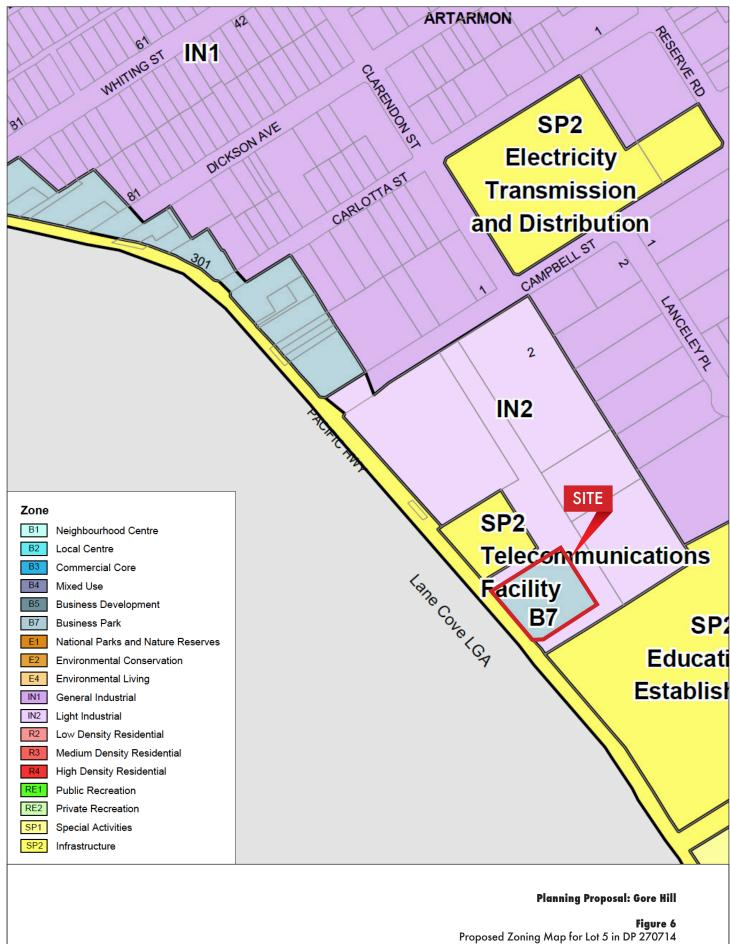


Planning Proposal: Gore Hill

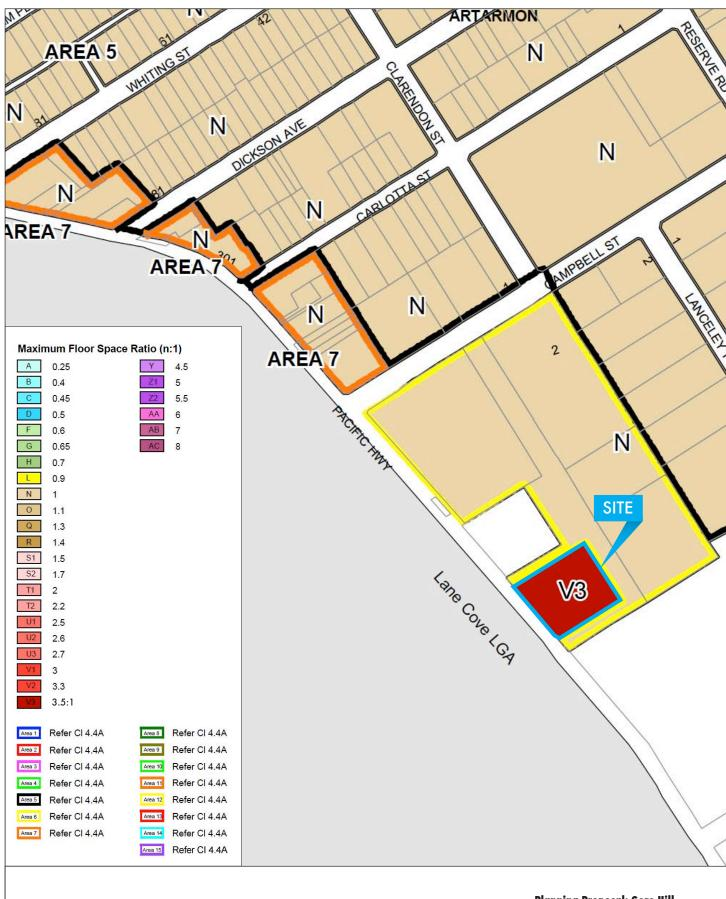
Figure 5

Excerpt from Willoughby LEP 2012 - Floor Space Ratio Map Land to which the Planning Proposal Relates









Planning Proposal: Gore Hill

Figure 7

Proposed Floor Space Ratio Map for Lot 5 in DP 270714

